Appendix B - "Find Your Site" and Area Maps

Site ID	Site Name/Address	Map Reference	Appraisal Page No. (Appendix C)
BF01	68-72 West Street Rochford	MAP M	881
BF02	162-168 High Street, Rayleigh	MAP D	886
BF03	247 London Road, Rayleigh	MAP B	891
BF04	Garage Block, West Street, Rochford	MAP M	896
BF05	Castle Road Recycling Centre, Rayleigh	MAP C	901
BFR1	Star Lane Industrial Estate, Great Wakering	MAP P	856
BFR2	Eldon Way/Foundry Industrial Estate, Hockley	MAP G	861
BFR4	Rawreth Industrial Estate, Rayleigh	MAP B	866
CFS001	Rayleigh Garden Centre, Eastwood Road, Rayleigh	MAP E	1
CFS002	Land at Nursery Corner, between Rectory Road and Hall Road, Hawkwell	MAP I	6
CFS003	Land at junction of The Drive and Disraeli Road, Rayleigh	MAP E	11

CFS004	Land in Little Wakering next to Barling Magna C.P. School	MAP W	16
CFS005	Plot 13, South-West side of London Road, Rayleigh	MAP B	21
CFS006	Lane Field, Watery Lane, Hullbridge	MAP A	26
CFS007	Land to the rear of Golden Cross Road, Nelsons Road and Brays Lane, Ashingdon	MAP R	31
CFS008	Land at The Chase, Ashingdon, Rochford, Essex	МАР Н	36
CFS009	340-370 Eastwood Road, Rayleigh, Essex	MAP E	41
CFS010	Roverdene, Ellesmere Road, Ashingdon, Rochford, Essex	MAP H	47
CFS011	Land between Victoria Drive SS3 0AT, Seaview Drive SS3 0BE and Shoebury Road Great Wakering SS3 0BA	MAP Q	52
CFS012	Land East of bend, Gardiners Lane, Canewdon, Rochford, Essex SS4 3PR	MAP T	57
CFS013	Land at rear of Newton Hall Gardens, Ashingdon	MAP R	62

CFS014	Land opposite 1 to 10 Disraeli Road, Rayleigh	MAP E	67
CFS015	Land south-east of the junction of Lower Road and Hullbridge Road, Hullbridge	MAP A	72
CFS016	Tyndol, Chelmsford Road, Rawreth, Wickford SS11 8SY	MAP B	77
CFS017	Greenacres, Victor Gardens, Hawkwell	MAP I	83
CFS018	Land between The Grange and Red Roof in Ironwell Lane SS5 4JY	MAP I	89
CFS019	Land adjacent to Newhall Road and Lower Road, Hockley	MAP H	94
CFS020	Land rear of St Marys Church, Rectory Road, Hawkwell	MAP I	99
CFS021	Land between Cynara & Holmfield, Canewdon Road, Ashingdon	MAP H	104
CFS022	Meadowbrook Farm, Ironwell Lane, Rochford	MAP J	109
CFS023	Land north and east of Malvern Road, Hockley	MAP H	114
CFS024	Land north of Merryfields Avenue, Hockley	MAP G	119
CFS025	Land south of Montefiore Avenue, Rayleigh	MAP B	125

Land east of Kingsway, Hullbridge	MAP A	129
Land north of Bull Lane, Rayleigh	MAP F	134
Land adjacent to Brayside, Brays Lane, Rochford	MAP R	139
Land at Turrett Farm, Napier Road, Rayleigh	MAP F	144
Creek View, Beckney Avenue, Hockley	MAP H	149
Land north of Rawreth Lane and east of Parkhurst Drive, Rayleigh	MAP B	154
Land west of Pudsey Hall Lane, Canewdon	MAP S	159
Land south of Pooles Lane, Hullbridge	MAP A	164
Land adjacent to Newhouse Farm, Poynters Lane, Great Wakering	MAP Q	169
Land west and north of Rochford Hall, Hall Road, Rochford	MAP L	174
Land adjacent to Rectory Terrace off Rectory Road, Hawkwell	MAP I	179
The Ramblers & Dahlia Lodge, Eastwood Rise, Leigh	MAP K	184
	Land north of Bull Lane, Rayleigh Land adjacent to Brayside, Brays Lane, Rochford Land at Turrett Farm, Napier Road, Rayleigh Creek View, Beckney Avenue, Hockley Land north of Rawreth Lane and east of Parkhurst Drive, Rayleigh Land west of Pudsey Hall Lane, Canewdon Land south of Pooles Lane, Hullbridge Land adjacent to Newhouse Farm, Poynters Lane, Great Wakering Land west and north of Rochford Hall, Hall Road, Rochford Land adjacent to Rectory Terrace off Rectory Road, Hawkwell	Land north of Bull Lane, Rayleigh Land adjacent to Brayside, Brays Lane, Rochford Land at Turrett Farm, Napier Road, Rayleigh Creek View, Beckney Avenue, Hockley Land north of Rawreth Lane and east of Parkhurst Drive, Rayleigh Land west of Pudsey Hall Lane, Canewdon Land south of Pooles Lane, Hullbridge MAP A Land adjacent to Newhouse Farm, Poynters Lane, Great Wakering Land west and north of Rochford Hall, Hall Road, Rochford MAP I Land adjacent to Rectory Terrace off Rectory Road, Hawkwell MAP K

CFS038	Plots 138/139/140 Ashingdon Park Estate, Lyndhurst Road, off Fambridge Road, Ashingdon	MAP H	189
CFS039	Plots 1/2/3 New Hall Estate, Greensward Lane, Hockley	MAP H	194
CFS040	Eastview House and Haslemere, Church Road, Hockley	MAP G	199
CFS041	La Vallee Farm, Lower Road, Hockley	MAP A	204
CFS042	Tower Farm, Lower Road, Hullbridge	MAP A	209
CFS043	Bolt Hall Farm, Lark Hill Road, Canewdon	MAP T	214
CFS044	15 Southview Close, 270 Eastwood Road, and land to the rear of 270 Eastwood Road (Acacia Nurseries), Rayleigh	MAP E	219
CFS045	Belchamps Scout Site, Holyoak Lane, Hawkwell	MAP I	224
CFS046	Plot 37/38/39 Ashingdon Park Estate, Arundel Road, Ashingdon	MAP H	229
CFS047	36 Connaught Road, Rayleigh SS6 8UX	MAP E	234
CFS048	287 Daws Heath Road, Rayleigh SS6 7NS	MAP E	239
CFS049	72 Main Road, Hawkwell	MAP I	244

CFS050	Former Castle Point and Rochford Adult Community College, Rocheway, Rochford	MAP M	249
CFS051	Plots 74 to 79 Fambridge Road, Ashingdon	МАР Н	254
CFS052	Land north of Merrifields and south of Scaldhurst Farm, Lark Hill Road, Canewdon	MAP S	259
CFS053	Land south of 38 and 39 Wellington Road, Rayleigh	MAP F	264
CFS054	Land rear of 17 and 19 South View Close, Rayleigh	MAP E	269
CFS055	Fairlawns Farm, Arterial Road, Rayleigh	MAP D	274
CFS056	Stewards Yard, Wakering Road, Great Wakering	MAP Q	279
CFS057	Land east of Star Lane and north of Poynters Lane, Great Wakering	MAP Q	284
CFS058	Land south of Anchor Lane, Canewdon	MAP T	290
CFS059	Land at Sandhill Road, Eastwood	MAP K	295
CFS060	Land west of Little Wakering Road, Little Wakering	MAP P	300

CFS061	Land between Lambourne Hall Road and Gardiners Lane, Canewdon	MAP T	305
CFS062	Land north of Lambourne Hall Road, Canewdon	MAP T	310
CFS063	Land south of Watts Lane, Rochford	MAP M	315
CFS064	Land north and east of Folly Chase, Hockley	MAP G	320
CFS065	Land east of Shoebury Road and South of New Road, Great Wakering	MAP P	325
CFS066	Circus Field, Land west of Southend Road, Rochford	MAP N	330
CFS067	Three Ashes, land to the south of Tinkers Lane, Rochford	MAP N	335
CFS068	Land at Lower Wyburns farm, to the south of Daws Heath Road, Rayleigh	MAP E	340
CFS069	Land at Lower Wyburns farm, to the north of Daws Heath Road, Rayleigh	MAP E	345
CFS070	Land south of Conway Avenue and west of Shoebury Road, Great Wakering	MAP P	350
CFS071	Land north of Barling Road, Barling	MAP O	355

CFS072	Land south of Cagefield Road and east of Stambridge Road, Great Stambridge	MAP U	360
CFS073	Land north of Cagefield Road and east of Stambridge Road, Great Stambridge	MAP U	365
CFS074	Land south of Mount Bovers Lane, Hockley	MAP I	370
CFS075	Land at Canewdon Hall Farm, Canewdon	MAP T	375
CFS076	Land to the north of Sutton Road, Rochford	MAP N	380
CFS077	Land to the north of Great Wheatley Road, Rayleigh	MAP D	385
CFS078	Land west of Cherry Orchard Way and south of Cherry Orchard Lane, Rochford	MAP J	390
CFS079	Land west of Cherry Orchard Way and east of Cherry Orchard Lane, Rochford	MAP J	395
CFS080	Land east of Cherry Orchard Way, Rochford	MAP J	400
CFS081	Land at Stroud Green, north of Hall Road, Rochford	MAP J	405

CFS082	Land between Ironwell Lane and Hall Road, Hawkwell	MAP J	410
CFS083	Land south of Hall Road and west of Ark Lane, Rochford	MAP J	415
CFS084	Land south of Hall Road, Rochford	MAP J	420
CFS085	Land west and north of Rochford Hall, Hall Road, Rochford	MAP L	425
CFS086	Land between Rivendell and Brookside, Napier Road, Rayleigh	MAP F	430
CFS087	Land between Western Road and Weir Farm Road, Rayleigh	MAP D	435
CFS088	Land between The Brambles and Bo Via, Clements Hall Lane, Hawkwell	MAP I	440
CFS089	Land adjacent to Dunsmure, The Drive, Rayleigh	MAP E	445
CFS090	Land South of Paglesham Road, Paglesham East End	MAP V	450
CFS092	Moat Farm, Chelmsford Road, Rawreth	MAP B	455
CFS093	Greenacres and adjacent land, Victor Gardens, Hawkwell	MAP I	460
CFS094	Land west of Ash Green, Canewdon	MAP T	465

CFS095	Peggle Meadow, Southend Road, Rochford	MAP N	470
CFS096	43-45 South Street, Rochford	MAP M	475
CFS097	Tithe Park, Poynters Lane, Great Wakering	MAP Q	480
CFS098	Land north of Napier Road, Rayleigh	MAP F	485
CFS099	Land to the west of Hullbridge	MAP A	490
CFS100	Land at Nevendon Salvage and adjacent land to the east, Lower Road, Hullbridge, Essex	MAP A	495
CFS101	Brandy Hole Yacht Club, Kingsman Farm Road, Pooles Lane, Hullbridge	MAP A	500
CFS102	Land to the north of Eastwood Road, east of The Drive, south of Warwick Road, Rayleigh	MAP E	505
CFS103	Rosedene, Barrow Hall Road, Barling	MAP O	510
CFS104/BF R3	Stambridge Mills, Mill Lane, Stambridge	MAP L	515
CFS105	Land north of Hambro Hill, Rayleigh	MAP F	520
CFS106	Land between Couplings and Nebkitt, Wellington Avenue, Hullbridge	MAP A	525

CFS107	Land south of Roaming, Wellington Road, Hullbridge	MAP A	530
CFS108	Land north of Friday Woods, Wellington Road, Hullbridge	MAP A	535
CFS109	Land between The Groves and Joydene, Wellington Avenue, Hullbridge	MAP A	540
CFS110	The Bush, Wellington Avenue, Hullbridge	MAP A	545
CFS111	Land north of Coombes Grove, Rochford	MAP L	550
CFS112	Land to the west of Stambridge Mills, Mill Lane, Rochford	MAP L	555
CFS113	Land to the east of Mill Lane, Rochford	MAP L	560
CFS114	Land to the rear of The Cherry Tree Pub, Stambridge Road, Rochford	MAP L	565
CFS115	Land to the west of Little Wakering Road, Great Wakering	MAP P	570
CFS116	Land south of Coombes Farm, Stambridge Road, Rochford	MAP M	575
CFS117	120-122 Stambridge Road, Rochford	MAP M	580
CFS118	The Paddock by Clements Hall Way, Rectory Road, Hawkwell	MAP I	585

		1.4455	l=oo
CFS119	Land south of King George's Field, Ashingdon	MAP R	590
CFS120	Land east of Kingsway and Cranleigh Gardens, Hullbridge	MAP A	595
CFS121	Land north of A127, Rayleigh	MAP D	600
CFS122	Land north of Paglesham Road, west of Waterside Road, Paglesham East End	MAP V	605
CFS123	Land at 1 and 2 Sutton Ford Cottages, Sutton Road, Rochford	MAP N	610
CFS124	Land east of Little Stambridge Hall Lane, Rochford	MAP L	615
CFS125	Land at 36 Barling Road, Barling	MAP O	620
CFS126	Land north of Brays Lane, Ashingdon	MAP R	625
CFS127	Eastwood Nurseries, off Bartletts, Rayleigh	MAP E	630
CFS128	Land adjacent to 205 Lower Road, Hullbridge	MAP A	635
CFS129	Boness, Canewdon View Road, Rochford	MAP R	640
CFS130	Lavender Lodge, Canewdon View Road, Rochford	MAP R	645
CFS131	Beehive, Canewdon View Road, Rochford	MAP R	650

CFS132	Ivanhoe Nursery, Ironwell Lane, Hawkwell	MAP I	655
CFS133	Land south of Ashingdon Road, Ashingdon Road, Ashingdon	MAP H	660
CFS134	Land between Eastwood Rise and Rayleigh Avenue, Eastwood	MAP K	665
CFS135	Land at Flemings Farm Road, Eastwood	MAP K	670
CFS136	The Dell, Madrid Avenue, Rayleigh	MAP B	675
CFS137	Land at Hambro Nurseries, Chelmsford Road, Rawreth	MAP B	680
CFS138	Land to the south of Windmere Avenue, Hullbridge	MAP A	685
CFS139	Land north of Hooley Drive, Rayeligh	MAP B	690
CFS140	Old Nursery, Ironwell Lane, Hawkwell	MAP I	695
CFS141	Stewards Elm Farm, Stewards Elm Farm Lane, Great Stambridge, Rochford	MAP U	700
CFS142	Land at Barrow Hall Road, Little Wakering	MAP O	705
CFS143	Aquascapes Swimming Pool Showroom, Offices and Yard and Workshop	МАР В	710

CFS144	Land adjacent to Chichester Hall, London Road Hall, London Road	MAP B	715
CFS145	Land adjacent to Chichester Hall, London Road, Rawreth	MAP B	720
CFS146	Land at Rawreth Hall Farm, Rawreth Lane, Rawreth	MAP B	725
CFS147	Land north of London Road, Rayleigh	MAP B	730
CFS148	Land north of Rawreth Lane, Rawreth	MAP B	735
CFS149	Lane Field and Hullbridge Hill, Watery Lane, Hullbridge	MAP A	740
CFS150	Land on the north side of Victor Gardens, Hockley	MAP I	745
CFS151	Long Lane, Hullbridge	MAP A	750
CFS152	Cherry Hill Farm, Chelmsford Road, Rawreth	MAP B	755
CFS153	Land west of Common Road, Great Wakering	MAP P	761
CFS154	The Dell, Madrid Avenue, Rayleigh, SS6 9RJ	MAP B	766
CFS155	Land at Fossetts Farm, Rochford	MAP N	771

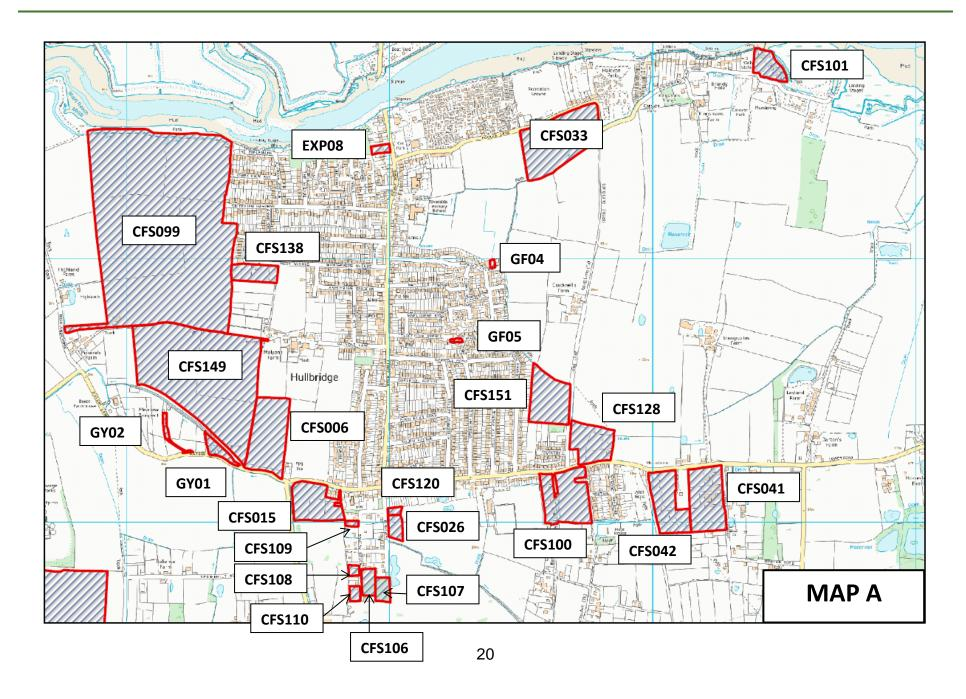
CFS156	Lime Court and Poplar Court, Greensward Lane, Hockley, Essex, SS5 5HB & SS5 5JB	MAP G	776
CFS157	Sangster Court, Church Road, Rayleigh, Essex, SS6 8PZ	MAP C	781
CFS158	St Luke's Place, Daly's Road, Rochford, Essex, SS4 1RA	MAP L	786
CFS159	563A Ashingdon Road and land adjacent to corner of the Chase	MAP H	791
CFS161	57 High Road, Hockley, Essex, SS5 4SZ	MAP F	801
CFS162	Land to the rear of 158 Rawreth Lane and west of Parkhurst Drive, Rayleigh, Essex, SS6 9RN	MAP B	806
CFS163	Land at Lubards Lodge Farm, Hullbridge Road, Rayleigh, SS6 9QG	MAP B	811
CFS164	Land at Lubards Lodge Farm, Hullbridge Road, Rayleigh, SS6 9QG	MAP B	816
CFS165	Land east and west of Sutton Road, Rochford	MAP N	821
CFS166	Paglesham Church End	MAP V	826

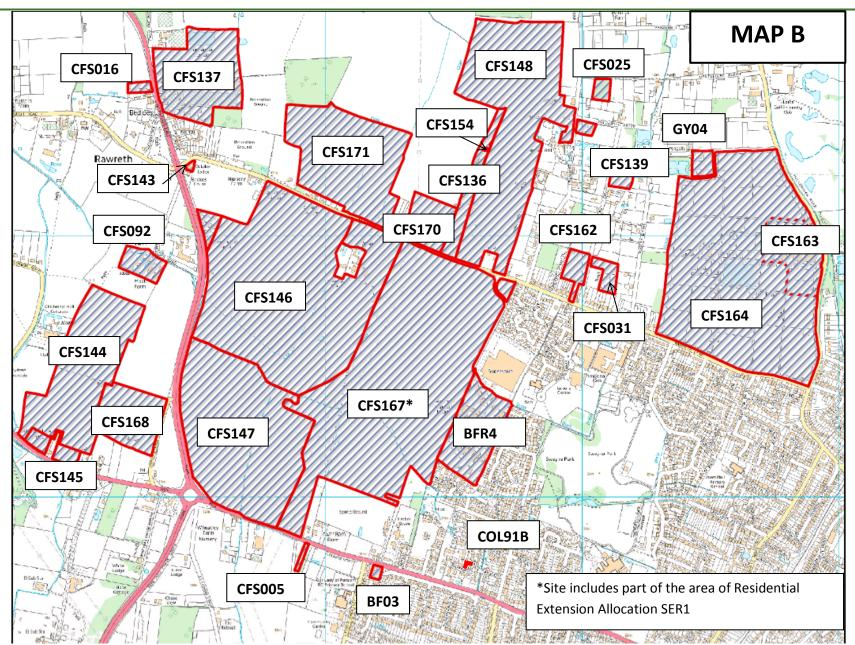
CFS168	Rayleigh (Carpenter's) Golf Range, Chelmsford Road, Rawreth, Essex, SS11 8TZ	MAP B	831
CFS169	Meadowlands, Victor Gardens, Hockley, SS5 4DY	MAP I	836
CFS170	Land North of Rawreth Lane, Rawreth	MAP B	841
CFS171	Land to the North of Rawreth Lane, Rawreth	MAP B	846
COL03	Rochford District Council Depot, South Street, Rochford	MAP M	941
COL13	The Freight House, Bradley Way, Rochford	MAP M	946
COL21	Council Offices, South Street, Rochford	MAP M	951
COL22	Public Car Park, Southend Road, Hockley	MAP G	956
COL25	Public Car Park, Old Ship Lane, Rochford	MAP M	961
COL26	Back Lane Car Park, Rochford	MAP M	966
COL27	Freight House Car Park, Rochford	MAP M	971
COL28	Public Car Park, Websters Way, Rayleigh	MAP C	976
COL29	Public Car Park, The Market, Hockley Road, Rayleigh	MAP C	981

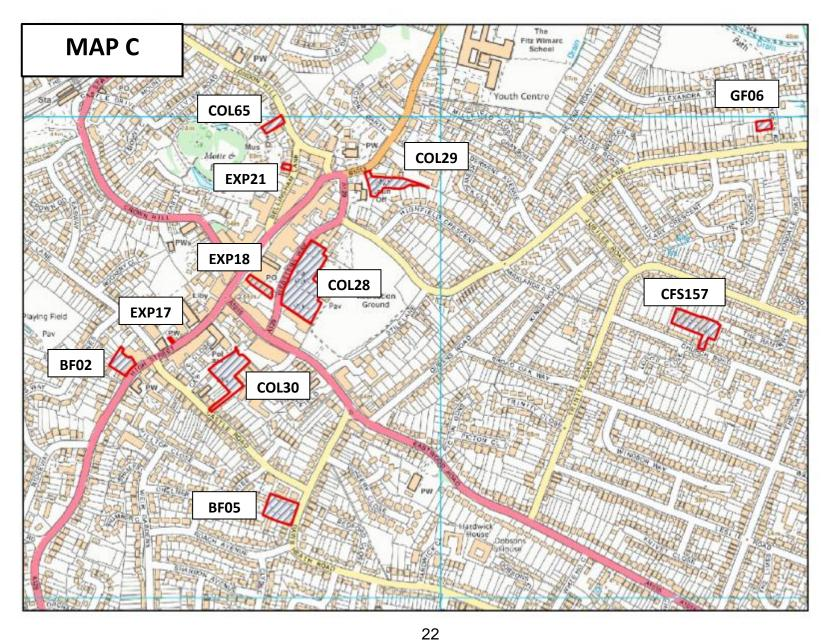
COL30	Public Car Park, Castle Road, Rayleigh	MAP C	986
COL38	Former Play Space, Malvern Road, Ashingdon	MAP H	991
COL56	Amenity Site E, Betts Farm Estate, Hockley	MAP G	996
COL65	21 London Hill, Rayleigh	MAP C	1001
COL83	Millview Meadows, Rochford	MAP M	1006
COL86	Public Garden, Southend Road, Rochford	MAP M	1011
COL88	Land Adjoining 57 South Street, Rochford	MAP M	1016
COL89	St Teresa's, 57 South Street, Rochford	MAP M	1021
COL91	Vacant Land, Cagefield Road, Stambridge	MAP U	1026
COL91A	Land Adjacent 14 Hambro Close, Rayleigh, Essex	MAP F	1031
COL91B	Land in and around Hartford Close and Maine Crescent, Rayleigh	MAP B	1036
COL91C	Land adjacent Malting Villas and Stambridge Road, Rochford	MAP M	1041
COL96	Land at Appleyard Avenue Hockley	MAP G	1046
EXP03	18 Albert Road, Ashingdon	MAP R	1071

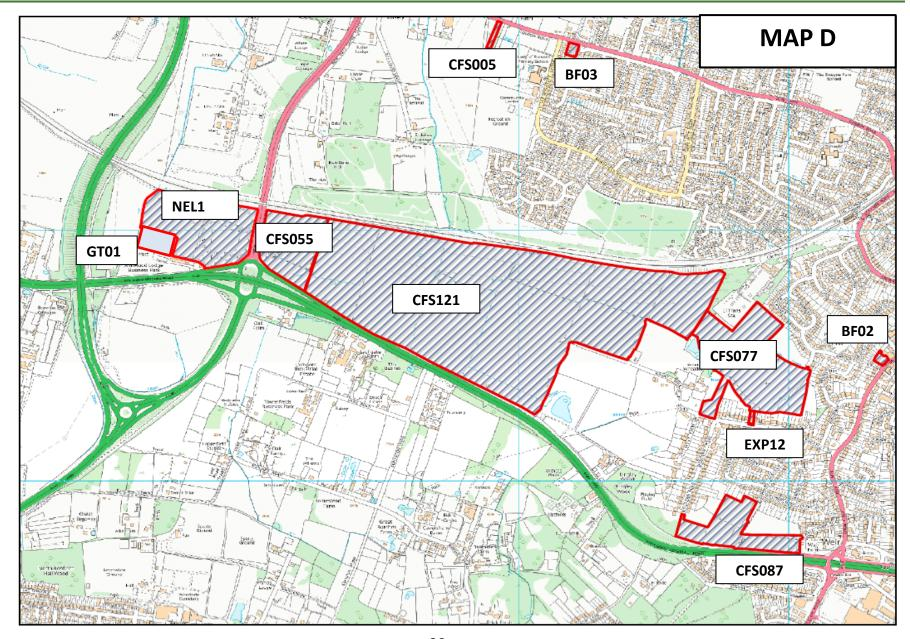
EXP04	Adjacent 200 Ashingdon Road	MAP R	1076
EXP08	289 Ferry Road, Hullbridge	MAP A	1081
EXP09	Land Opposite Maryon House, Bullwood Hall Lane, Hockley	MAP F	1086
EXP11	Great Wakering United Reformed Church, Chapel Lane, Great Wakering	MAP P	1091
EXP12	Land adjacent 44 Great Wheatley Road, Rayleigh	MAP D	1096
EXP14	Warren House 10-20 Main Road, Hockley	MAP G	1101
EXP15	7 Malting Villas Road, Rochford	MAP M	1106
EXP17	Resource House, 144A High Street, Rayleigh	MAP C	1111
EXP18	89 High Street, Rayleigh	MAP C	1116
EXP20	Land rear of 1-3 Read Close, Hawkwell	MAP I	1121
EXP21	23 Bellingham Lane, Rayleigh	MAP C	1126
EXP22	30 Woodlands Road, Hockley	MAP G	1131
GF01	Land north west of Hockley Station	MAP G	906
GF02	Land adjacent 213 High Street, Great Wakering	MAP P	911
GF03	Land Between 35-43 Victoria Drive, Great Wakering	MAP Q	916

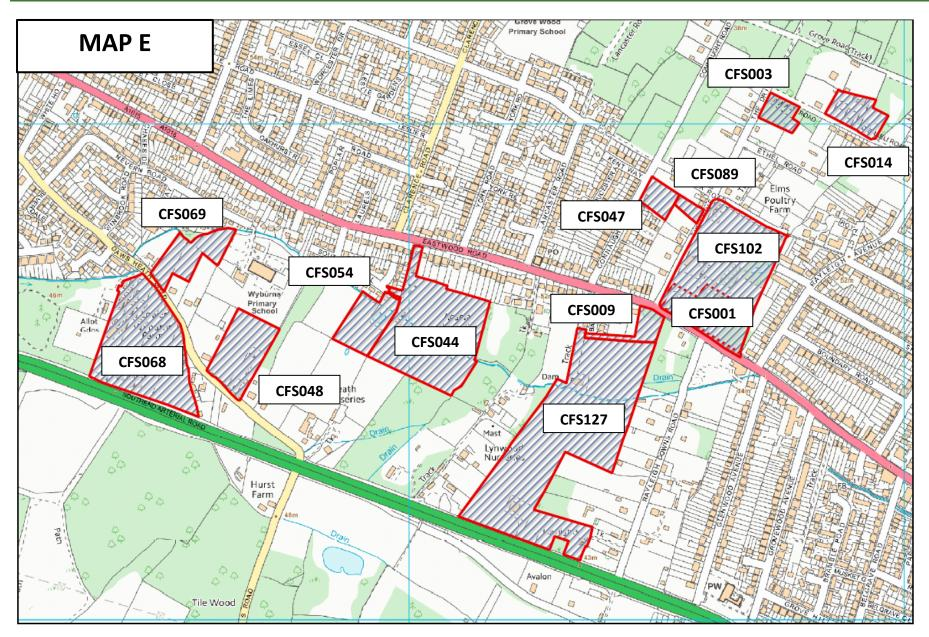
GF04	Land between 77-83 Keswick Avenue, Hullbridge	MAP A	921
GF05	Land adjacent 97 Crouch Avenue, Hullbridge	MAP A	926
GF06	Land rear of 175 Bull Lane, Rayleigh	MAP C	931
GF07	Land to the rear of 30-34 Lower Road, Hullbridge	MAP A	936
GT01	Michelins Farm, Rawreth	MAP D	871
GY01	Pumping Station, Rawreth	MAP A	1051
GY02	Land west of Pumping Station, Rawreth	MAP A	1056
GY03	Little Orchard, Vanderbilt Avenue, Rayleigh	MAP B	1061
GY04	Meadow View, Rayleigh	MAP B	1066
SER8	South East Ashingdon	MAP R	851
NEL1	Michelins Farm, Rawreth	MAP D	871
NEL2	Land South of Great Wakering	MAP Q	876
		<u>I</u>	

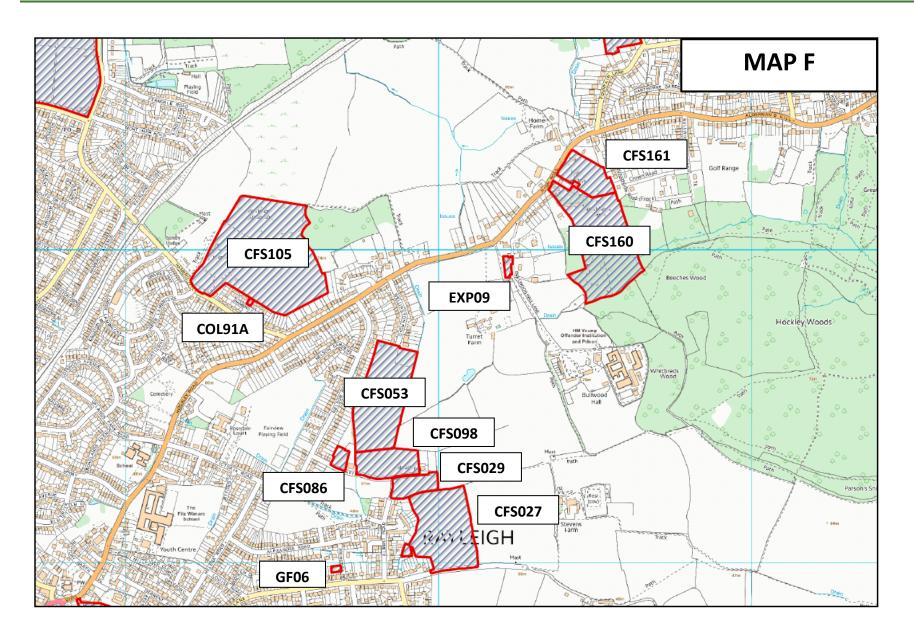


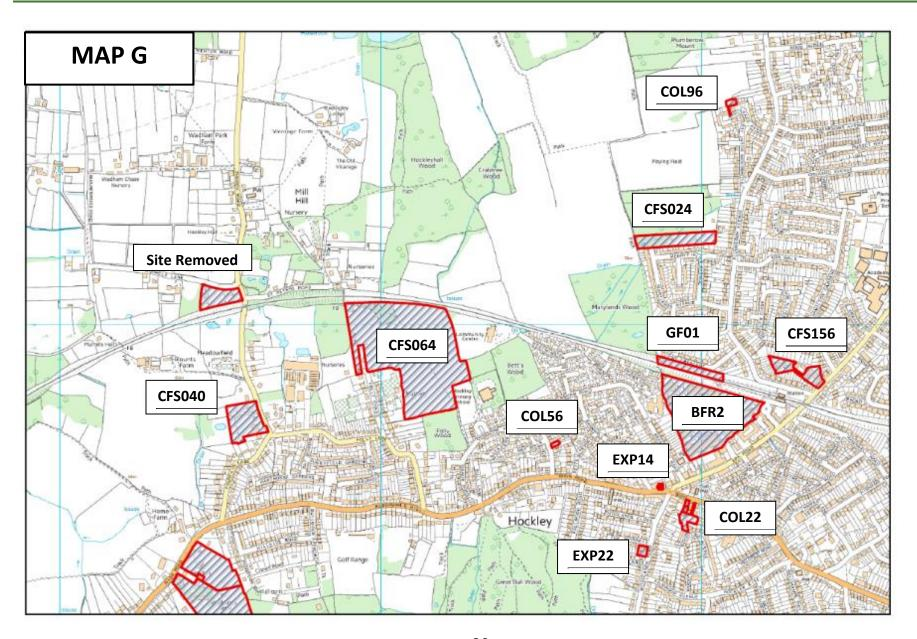


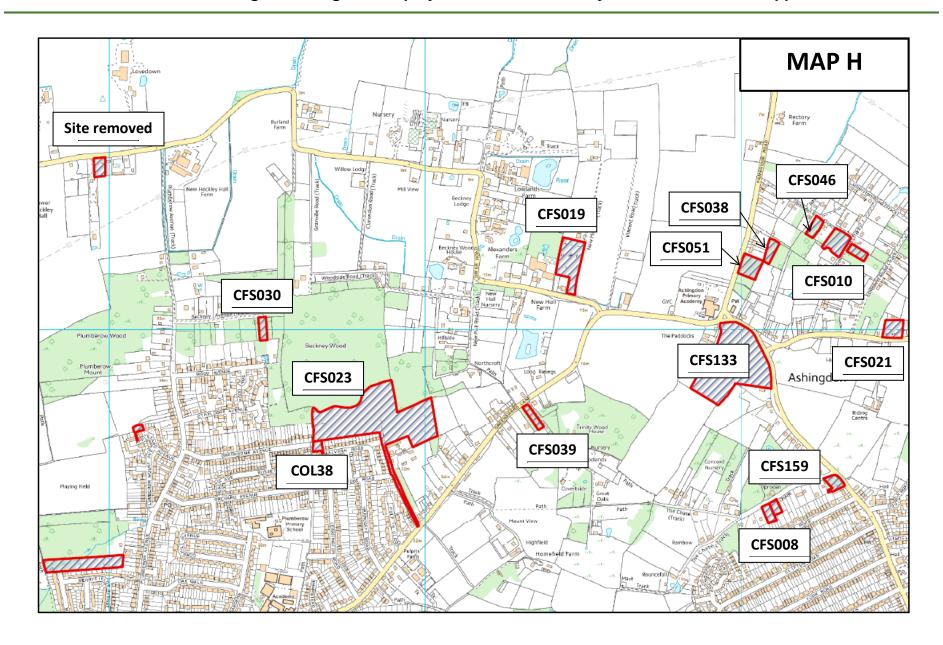


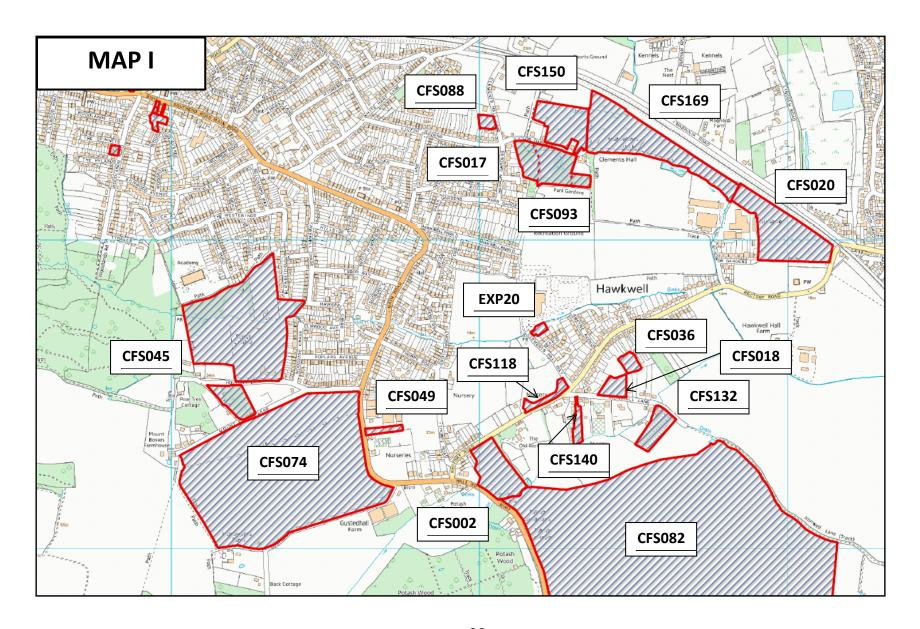


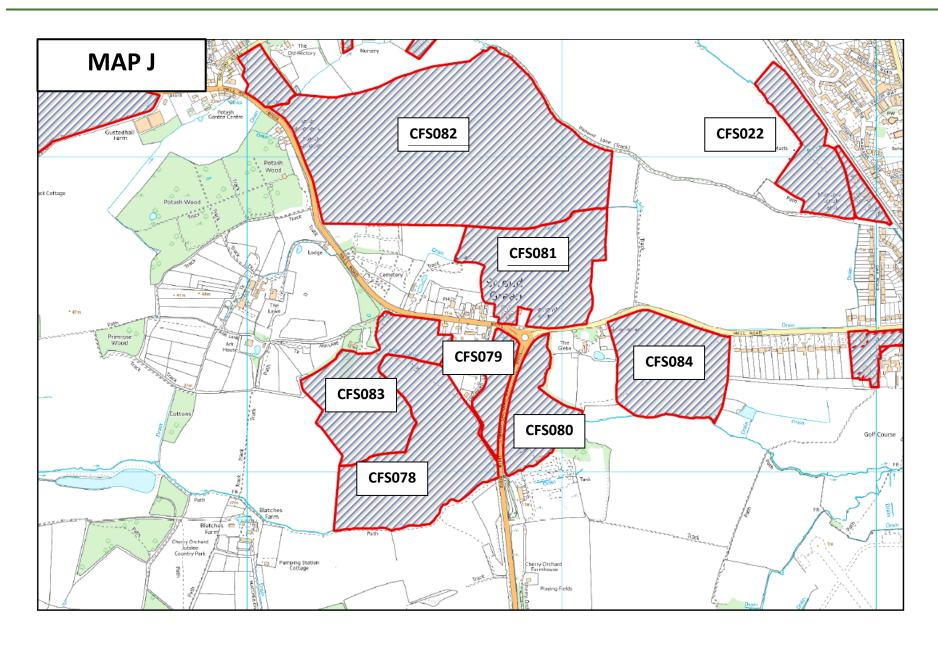


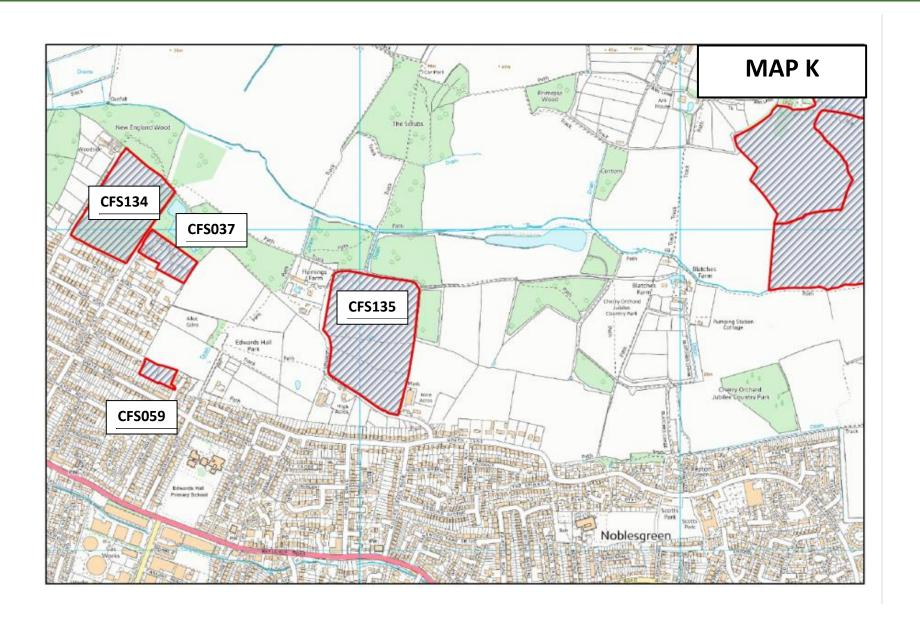


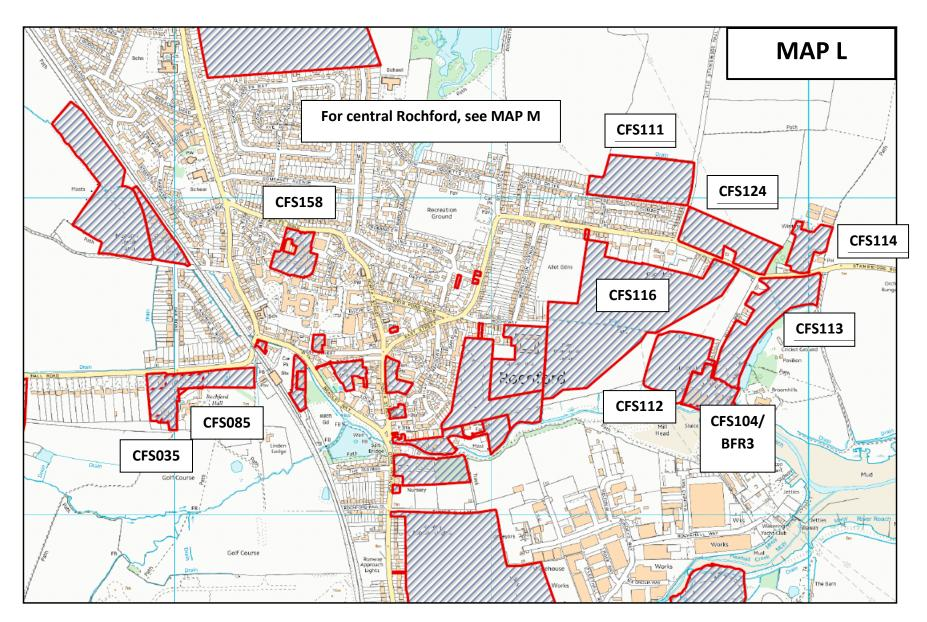












Rochford District Council Strategic Housing and Employment Land Availability Assessment 2017 – Appendix B

